



Hurricanes Katrina and Rita:

The Unwatering of New Orleans







- Sheer size caused devastation over 100 miles from the center of the storm
- Storm surge caused major catastrophic damage
- Over \$75 billion in damages, with economic impact of \$250 billion
- Hurricane Protection System overwhelmed by sheer magnitude and strength of the storm



Scope of Damages



US Army Corps of Engineers ®

- 169 miles of levee and floodwall
- 66 pump stations
- 4 gated structures





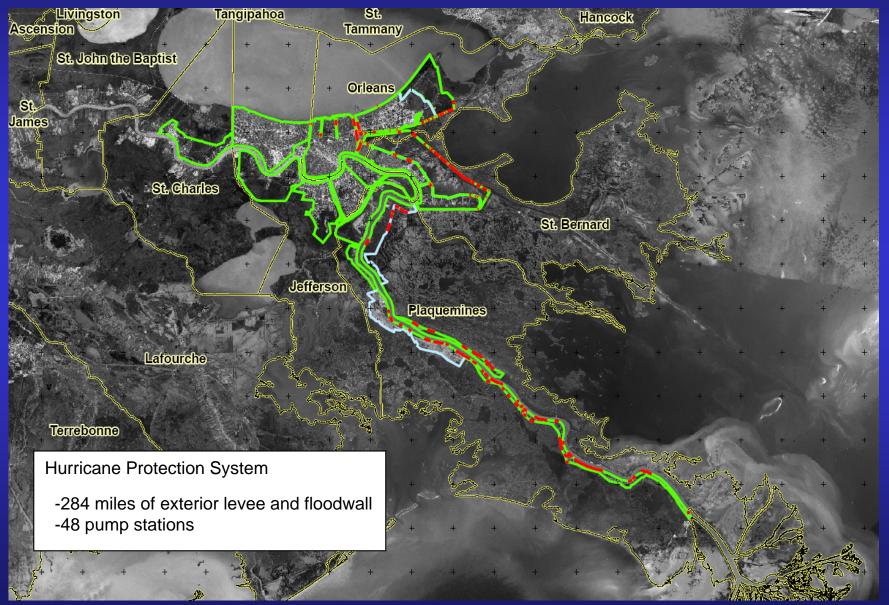




Affected Area



US Army Corps of Engineers ®









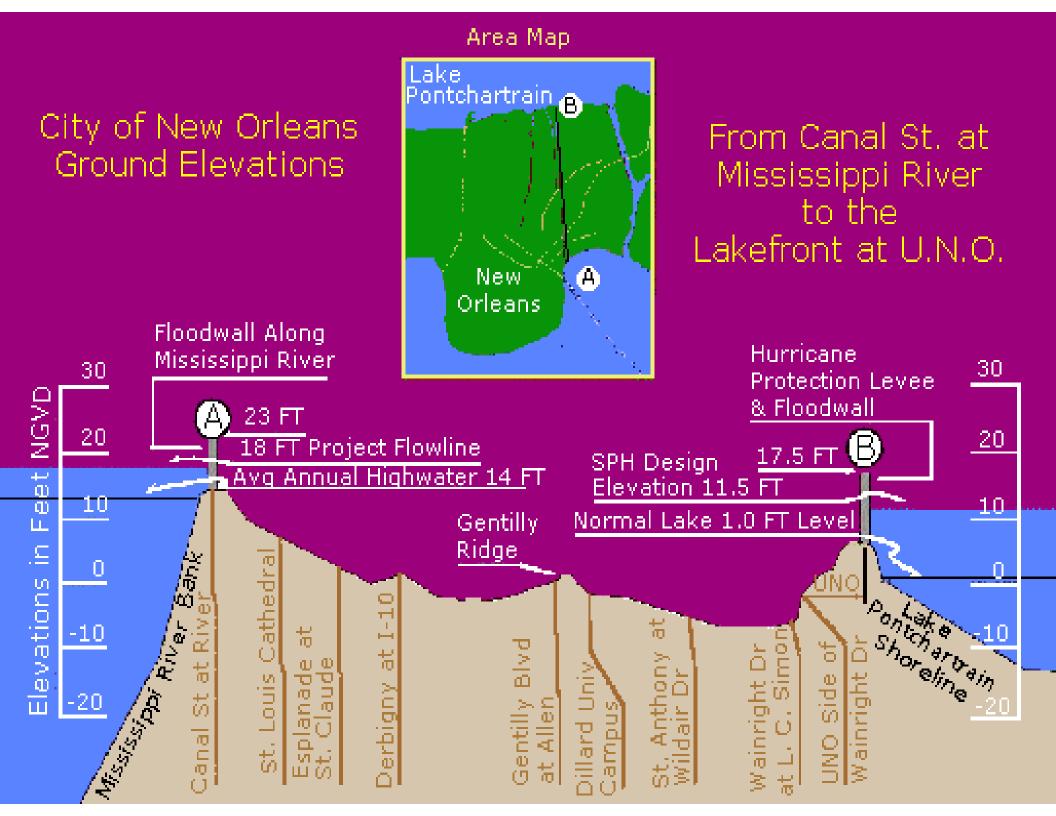


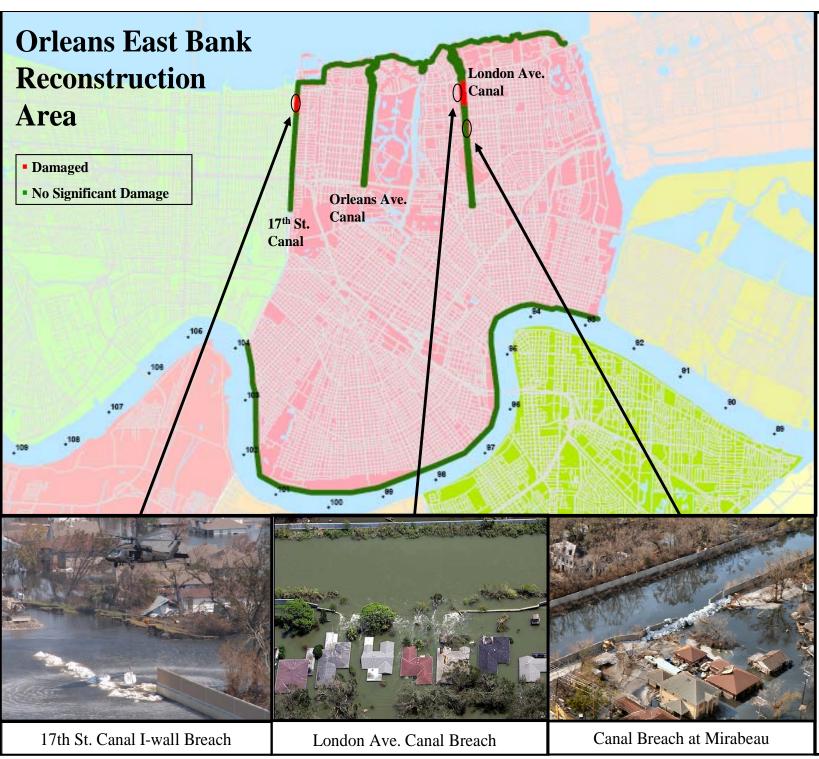
Metropolitan New Orleans



US Army Corps of Engineers ®







Local Authorities

- Orleans Levee District
- Orleans Parish Government
- N.O. Sewerage and Water Board
- Louisiana DOTD

Hurricane Protection System

- 19.2 miles of levee and floodwall
- 13 pump stations
- 15 roadway floodgates

Damage

- 1.1 miles of levee and floodwall
- 13 pump stations

Reconstruction Schedule

Construction	Start Complete	
Temp. Repairs	Oct. Nov.	
Hurricane Protection	Oct. May	
- Anticipate 9 construction contracts		
1 HZ/8(a)	~\$1M	
8 Unrestricted	~\$88M	







Orleans East Bank

US Army Corns





17th St Canal I-wall

London Ave. Canal Breach at Mirabeau Ave.




London Ave. **Canal Breach at Robert E. Lee Blvd.**





















Orleans East Bank - London Avenue Outfall Canal



Metropolitan New Orleans



US Army Corps of Engineers ®



w w



Flooding of Container Storage Yard



Northern 9th Ward Breach



Sheetpile Floodwall Collapse

Inner Harbor Navigation Canal Reconstruction Area



Local Authorities

- Orleans Levee Distric
- Port of New Orleans
- Louisiana DOTD

Hurricane Protection System

- 12.3 miles of floodwall and levee

Damage

- 5 miles of floodwall and levee



One Team: Relevant, Ready, Responsive, Reliable =

As of 11 1100 OCT 05













IHNC







Flooding of Container Storage Yard near France Road

> Sheetpile Floodwall Collapse – 9th Ward (East Side)




Florida Ave. Bridge Northern 9th Ward Breach (east side)



US Army Corps

Basic Strategy











Orleans Parish - Inner Harbor Navigational Canal







Orleans Parish - IHNC Floodwalls





Orleans Parish - Inner Harbor Navigational Canal



Local Authorities

- Orleans Leve<mark>e District</mark>
- Orleans Parish Government
- N.O. Sewerage and Water Board
- Louisiana DOTD

Hurricane Protection System

- 39 miles of exterior levee and floodwall (I-wall)
- 8 miles of interior levee
- 8 pump stations
- 2 highway floodgates
- 1 railroad floodgate

Damage

- 4.6 miles of exterior levee and floodwall
- 8 pump stations





New Orleans East



US Army Corps of Engineers ®



Citrus Back Levee – NOE04















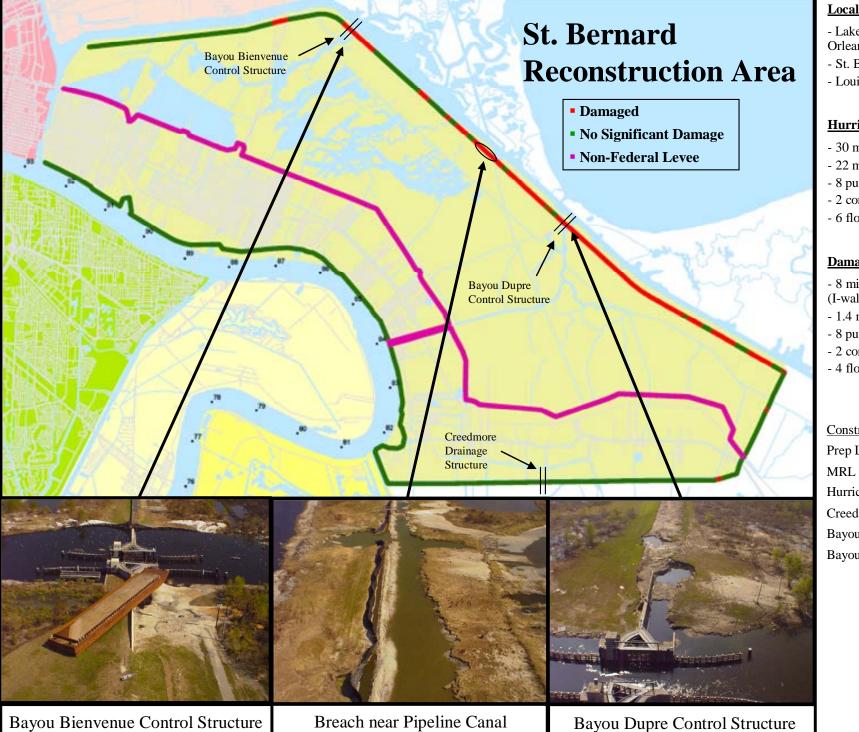
New Orleans - East Reach A NOE02







New Orleans - East Reach A – NOE03



Local Authorities

- Lake Borgne Basin Levee District / Orleans Levee District
- St. Bernard Parish Government
- Louisiana DOTD

Hurricane Protection System

- 30 miles of exterior levee and floodwall
- 22 miles of non-federal interior levee
- 8 pump stations
- 2 control structures
- 6 floodgates

Damage

- 8 miles of exterior levee and floodwall (I-wall)
- 1.4 miles of non-federal interior levee
- 8 pump stations
- 2 control structures
- 4 floodgates

Construction	<u>Start</u>	<u>Complete</u>
Prep Levee/Borrow	Oct.	Oct.
MRL	Oct.	May
Hurricane Protect.	Nov.	May
Creedmore Structure	Dec.	May
Bayou Dupre	Nov.	May
Bayou Bienvenue	Nov.	May









St. Bernard Parish - Bayou Bienvenue to Bayou Dupre STB04





St. Bernard Parish - Bayou Dupre to STA. 1007+91 - STB03





St. Bernard Parish - Bayou Dupree Control Structure STB06

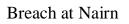


Plaquemines Reconstruction Area

- Damaged
- No Significant Damage
- Non-Federal Levee



Breach at Pointe A La Hache





Failed Floodwall at Triumph

Local Authorities

Plaquemines Parish Government (Buras, Grand Prairie, and Plaquemines Parish West Bank Levee Districts)
Louisiana DOTD

Hurricane Protection System

- 109 miles of Mississippi River levee and floodwall (34 miles part of NoV)
- 53 miles of Hurricane Protection back levee
- 6.5 miles of floodwall
- One marine floodgate
- Non-Federal/Private: 19 pump stations

<u>Damage</u>

- 20 miles of Mississippi River and Hurricane Protection levee

- 2 miles of floodwall

- Non-Federal/Private levees and pump stations – continuing to evaluate

Reconstruction Schedule

Construction	<u>Start</u>	Comp.
MRL	Oct.	Nov.
NOV	Oct.	May
	-	

- Anticipate 11 construction contracts

5 HZ/8(a) ~\$19M

6 Unrestricted ~\$60M










Plaquemines - Hurricane Protection Back Levees West Bank - St. Jude to City Price Reach - P19



Plaquemines - Hurricane Protection Back Levees West Bank - Reach A - P19



Plaquemines - Hurricane Protection Back Levees West Bank - Reach B1 - P18

Sunrise Pump Station





Plaquemines - Hurricane Protection Back Levees West Bank - Reach B1 - P18







Plaquemines - West Bank River Levee (WBRL) - across from Reach A - P19





Plaquemines - Hurricane Protection Back Levees East Bank - Reach C



Plaquemines - Hurricane Protection Back Levees East Bank - Reach C – P03















Program Statistics



US Army Corps of Engineers ®

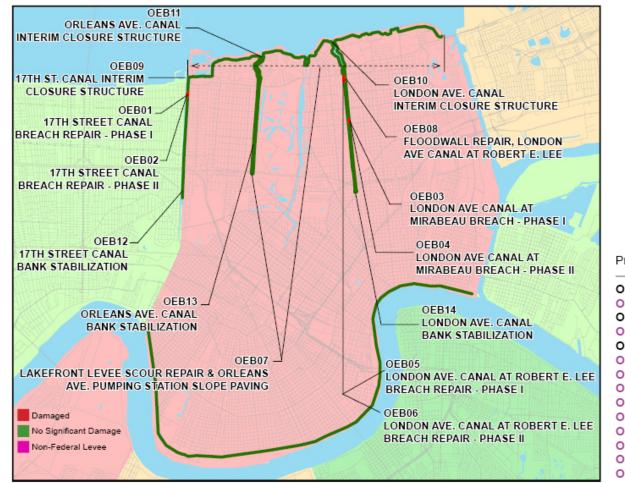
- \$798 million execution
- 5 million cy borrow material
- 155 vessels removed
- 59 Contracts
- 9 months to deliver







Orleans East Bank - Project Summary



Local Authorities

- Orleans Levee District
- City of New Orleans
- · N.O. Sewerage and Water Board
- Louisiana DOTD

Hurricane Protection System

- 19.2 miles of levee and floodwall
- 13 pump stations
- · 15 roadway floodgates

Damage

- 1.1 miles of levee and floodwall
- 13 pump stations

Awarded Contracts

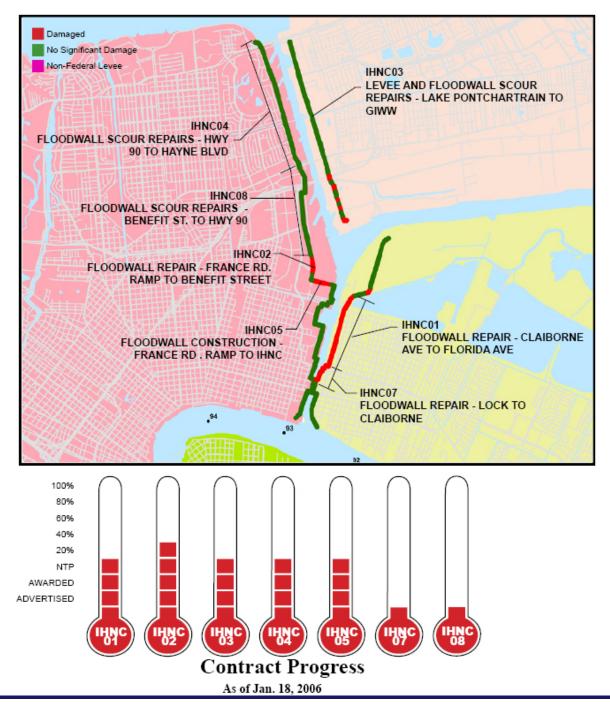
Project	Awarded/ Planned Amount (\$000)	Solicitation Method	Large/Small Business	Contractor HQ Location
DEB01	\$ 6,198	Unrestricted	Large	LA
DEB02	\$18,500			
DEB03	\$ 4,161	Unrestricted	Large	LA
DEB04	\$ 9,200			
DEB05	\$ 5,897	Hub Zone	Small	LA
DEB06	\$11,000			
DEB07	\$ 250			
DEB08	\$ 5,000			
DEB09	\$30,000			
DEB10	\$30,000			
DEB11	\$30,000			
DEB12	\$ 5,000			
DEB13	\$ 5,000			
DEB14	\$ 5,000			

Contract Progress As of Jan. 17, 2006 100% 80% 60% 40% 20% NTP AWARDED ADVERTISED 0EB 12 OEB OEB OEB OEB 0EB 0EB 10 0EB 11 OEB 04 0EB OEB

TOTALS \$ 16,256 Actual \$148,950 Planned \$165,206 TOTAL

OEB

IHNC - Project Summary



Local Authorities

- Orleans Levee District
- Port of New Orleans
- Louisiana DOTD

Hurricane Protection System

12.3 miles of floodwall and levee

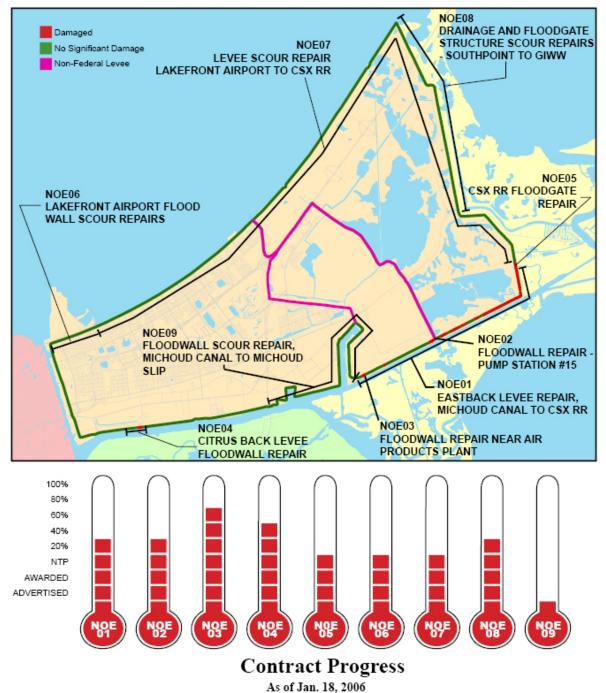
Damage

5 miles of floodwall and levee

Awarded Contracts

Project	Awarded /Planned Amount (\$000)	Solicitation Method	Large/Small Business	Contractor HQ Location
IHNC01 IHNC02 IHNC03 IHNC04 IHNC05 IHNC07 IHNC08	\$23,942 \$4,562 \$1,080 \$6,898 \$5,060 \$10,000 \$1,000	Unrestricted Unrestricted Unrestricted Hub Zone Unrestricted	Large Small Large Small Large	LA LA LA LA LA
TOTALS	\$41,542 \$11,000 \$52,542	Actual Planned TOTAL		

New Orleans East - Project Summary



Local Authorities

- Orleans Levee District
- Orleans Parish Government
- · N.O. Sewerage and Water Board
- · Louisiana DOTD

Hurricane Protection System

- 39 miles of exterior levee and floodwall (I-wall)
- 8 miles of interior levee
- · 8 pump stations
- 2 highway floodgates
- 1 railroad floodgate

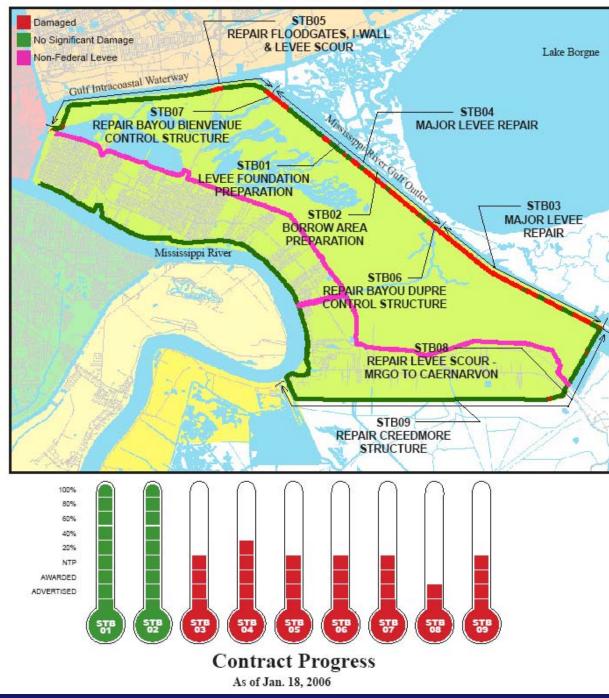
Damage

- 4.6 miles of exterior levee and floodwall
- 8 pump stations

Awarded Contracts

Project	Awarded/ Planned Amount (\$000)	Solicitation Method	Large/Small Business	Contractor HQ Location
NOE01 NOE02 NOE03 NOE04 NOE05 NOE06 NOE07 NOE08 NOE09	\$30,675 \$ 2,765 \$ 848 \$15,190 \$ 1,030 \$ 1,030 \$ 1,431 \$ 225 \$ 8,500	Unrestricted Unrestricted Hub Zone Unrestricted Unrestricted 8(a) 8(a) 8(a)	Large Large Small Large Large Small Small Small	LA LA LA LA LA LA
TOTALS	\$53,054 \$ 8,500 \$61,554	Actual Planned TOTAL		

Saint Bernard - Project Summary



Local Authorities

- Lake Borgne Basin Levee District / Orleans
- Levee District
- · St. Bernard Parish Government
- Louisiana DOTD

Hurricane Protection System

- 30 miles of exterior levee and floodwall
- 22 miles of non-federal interior levee
- 8 pump stations (St. Bernard)
- 1 Pump Station (Orleans)
- 2 control structures (Bayou Beinvenue & Bayou Dupre)
- 6 floodgates

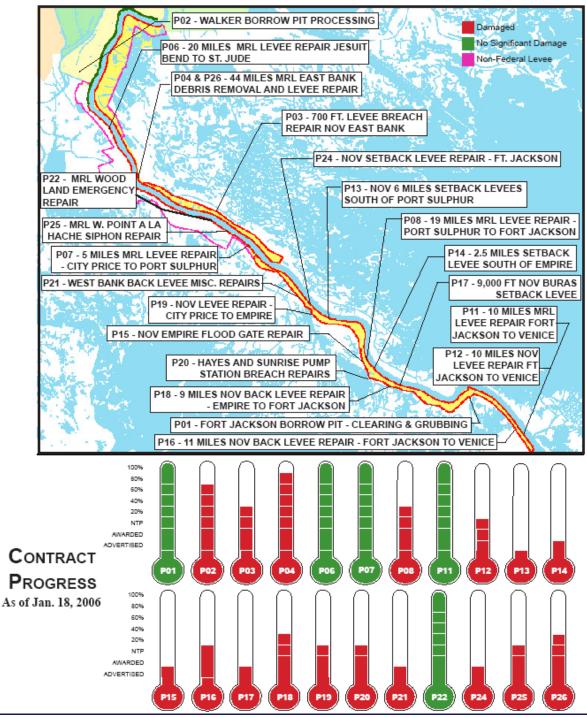
Damage

- 8 miles of exterior levee and floodwall (I-wall)
- 14 miles of non-federal interior levee
- 8 pump stations
- 2 control structures

Awarded Contracts

Project	Pla An	varded/ anned nount 6000)	Solicitation Method	Large/Small Business	Contractor HQ Location
STB01	\$	630	Hub Zone	Small	LA
STB02	\$	659	Hub Zone	Small	LA
STB03	\$1	4,375	Unrestricted	Large	National
STB04	\$1	1,732	Unrestricted	Large	LA
STB05	\$	1,995	8(a)	Small	LA
STB06	\$	7,952	Unrestricted	Large	LA
STB07	\$	7,994	Unrestricted	Small	LA
STB08	\$	3,000			
STB09	\$	250	8(a)	Small	LA
TOTALS	\$4	5,587	Actual		
	\$	3,000	Planned		
	\$4	8,587	TOTAL		

Plaquemines - Project Summary



Local Authorities

- Plaquemines Parish Government (Buras, Grand Prairie, and Plaquemines Parish West Bank Levee Districts)
- Louisiana DOTD

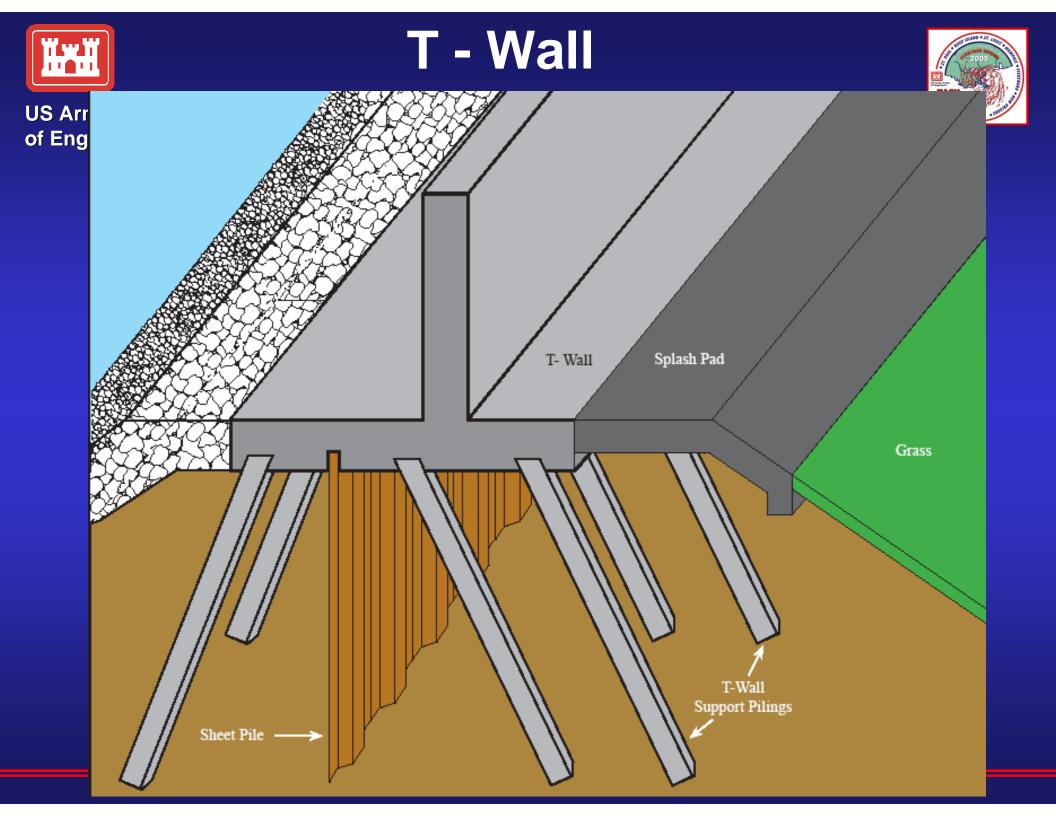
Hurricane Protection System

- 109 miles of Mississippi River levee and floodwall (34 miles part of NoV)
- · 53 miles of Hurricane Protection back levee
- · 6.4 miles of floodwall
- · One marine floodgate
- · Non-Federal/Private: 19 pump stations

Damage

- 150 miles of Mississippi River and Hurricane Protection levee
- · 6 miles of floodwall
- One marine floodgate
- · Non-Federal/Private levees and pump stations

		Contracts Awa	rded	
Project	Awarded/ Planned Amount (\$000)	Solicitation Method	Large/Small Business	Contractor HQ Location
P01 P02 P03 P04 P06 P07 P08 P11 P12 P13 P14 P15 P16 P17	\$ 567 \$ 800 \$ 1,879 \$ 400 \$ 4,260 \$ 1,470 \$ 7,968 \$ 433 \$ 5,586 \$ 7,599 \$ 19,129 \$ 900 \$ 927 \$ 21,160	8(A) Government 8(A) Government Unrestricted Unrestricted Government Unrestricted 8(A)	SMALL LARGE SMALL SMALL SMALL SMALL LARGE SMALL	LA NATIONAL LA LA LA LA LA NATIONAL LA
P18 P19 P20 P21 P22 P24 P25 P26	\$ 1,112 \$ 7,880 \$ 4,500 \$ 2,300 \$ 501 \$11,325 \$ 1,036 \$ 870	8(a) Unrestricted Unrestricted HUB Zone HUB Zone 8(a) Unrestricted	Small Large Large Small Small	
TOTALS	\$ 40,189 \$ 62,413 \$102,602	Actual Planned TOTAL		





US

of

Orleans East Bank



17th St Canal Breach (OEB01)

London Ave. Canal Breach at Mirabeau (OEB03)

London Ave. Canal Bre





17th Street Canal Closure Structure Location **US Army Corps**



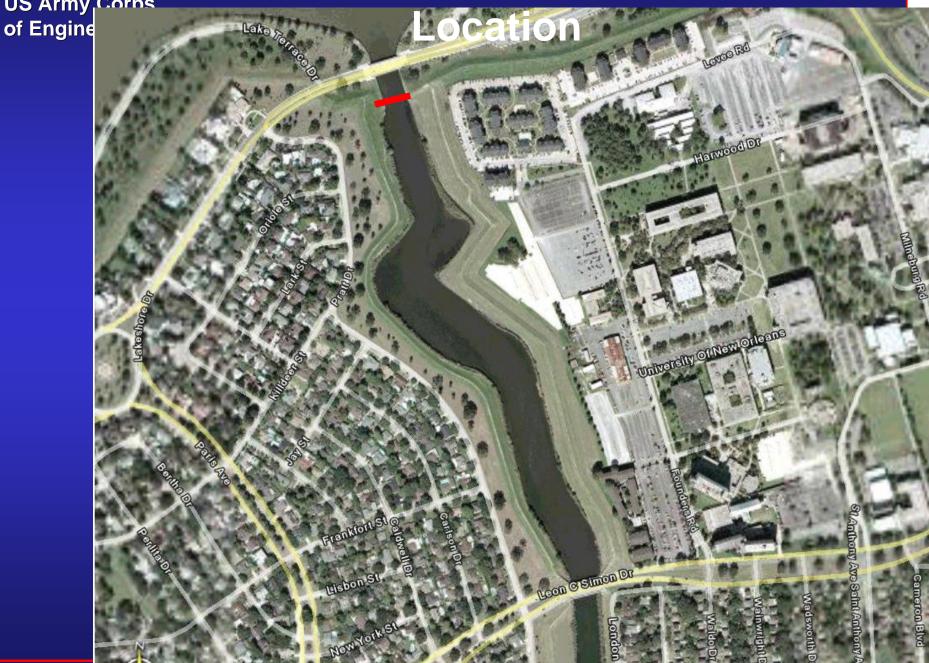






London Ave. Canal Closure Structure



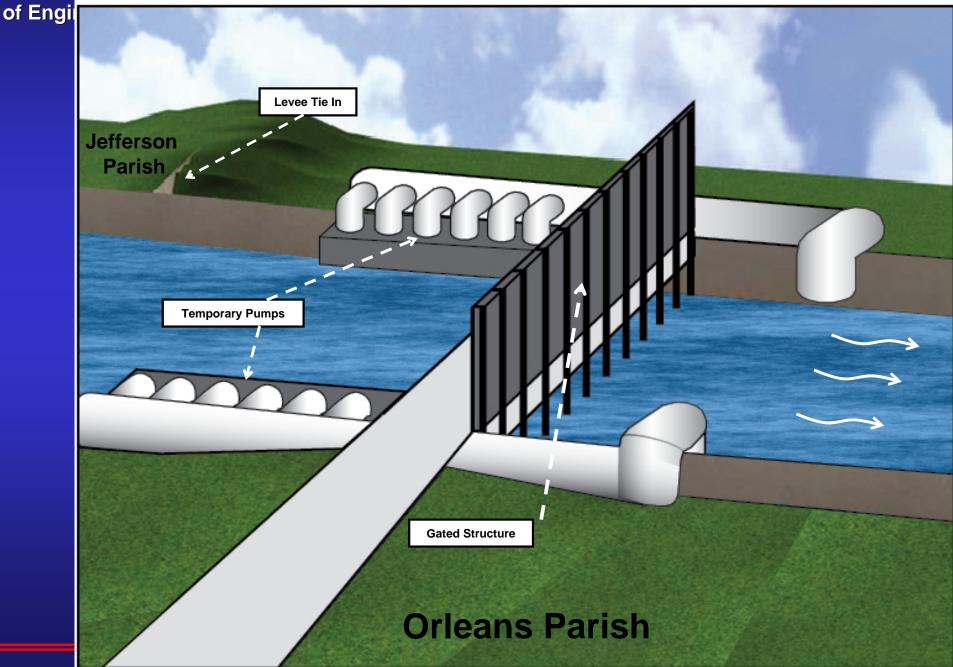


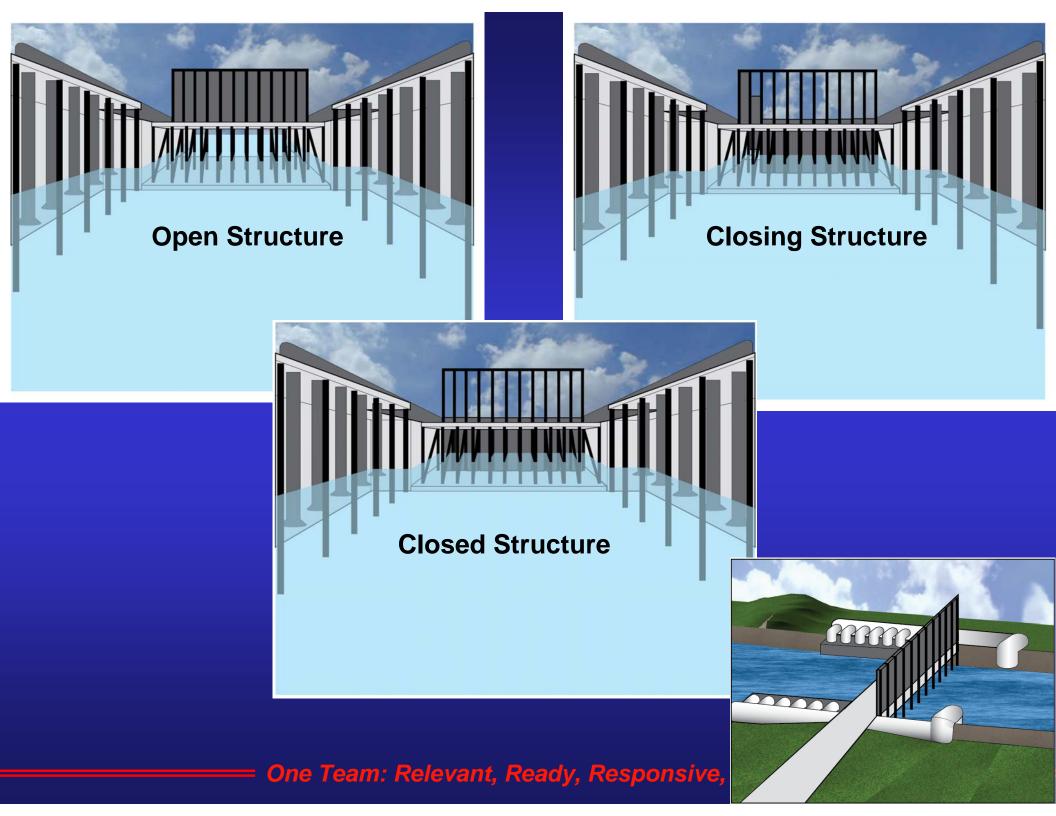
17th Street Canal Closure Structure



US Army Corps

Ĩ





North Claiborne to Florida Avenue

North Claiborne to Florida Avenue



France Road to Benefit Street



+ cose -

and a

France Road to Benefit Street

Elle

Citrus Back Levee Floodwall



Citrus Back Levee Floodwall

East of Bayou Dupre - MRGO

East of Bayou Dupre - MRGO



Bayou Bienvenue Control Structure



Bayou Bienvenue Control Structure

1 berger 144/ 4h

New Orleans to Venice Empire/Buras Area



New Orleans to Venice Empire/Buras Area



Sunrise Pump Station



Sunrise Pump Station





Better and Stronger

Before



US Army Corps of Engineers ®

- Stability
- Interim gated closure structure
- Quality soils
- Engineered features
 - Back scour protection
 - Deeper sheetpiles
 - Improved utility crossings
 - Hardened transition zones



